CORPORATE SERVICES DEPARTMENT

Director - Caroline Holland



Democracy Services London Borough of Merton Merton Civic Centre London Road Morden SM4 5DX

Direct Line: 0208 545 3356

Email: democratic.services@merton.gov.uk

Date: 8 November 2017

Dear Councillor

Notification of a Decision taken by the Cabinet Member for Regeneration, Environment and Housing

The attached non-key decision has been taken by the Cabinet Member for Regeneration, Environment and Housing, with regards to:

Proposed VNS CPZ Newstead Way & Somerset Road – Informal consultation.

and will be implemented at **noon on Monday 13 November 2017** unless a call-in request is received.

The <u>call-in</u> form is attached for your use if needed and refers to the relevant sections of the constitution.

Yours sincerely

Lisa Jewell Democracy Services

NON-KEY DECISION TAKEN BY A CABINET MEMBER

See over for instructions on how to use this form – all parts of this form must be completed. Type all information in the boxes. The boxes will expand to accommodate extra lines where needed.

1. Title of report and reason for exemption (if any)

Proposed VNS CPZ Newstead and Somerset – informal consultation.

2. Decision maker

Cabinet Member for Regeneration, Environment and Housing

3. Date of Decision

08/11/2017

4. Date report made available to decision maker

03/11/2017

5. Date report made available to the Chairs of the Overview and Scrutiny Commission and of any relevant scrutiny panel

N/A

6. Decision

That the Cabinet Member considers the issues detailed in this report and

- A) Notes the results of the informal consultation carried out between 7 and 29 September 2017 on the proposals to introduce a Controlled Parking Zone (CPZ) VNS to include Newstead Way and Somerset Road between Burghley Road and Church Road. Leaflet attached in Appendix 2
- B) Agrees to proceed with a statutory consultation to introduce VNS to include Newstead Way and Somerset Road, between Newstead Way (its eastern arm junction) and Church Road, operational Monday to Friday between 10am and 4pm as shown in Drawing No. Z78-348-01 Rev A and attached in Appendix 1.
- C) Agrees to proceed with the statutory consultation of the relevant Traffic Management Orders (TMOs) and the implementation of the 'At any time' waiting restrictions within the proposed zone as shown in Drawing No. Z78-348-01 and attached in Appendix 1
- D) Agrees to proceed with statutory consultation to introduce electric charging points in Somerset Road close to its junction with Newstead Way (eastern arm) as shown in Drawing No. Z78-348-01 and attached in Appendix 1
- E) Agrees to abandon the proposed VSN CPZ in Somerset Road between Burghley Road and Newstead Way (its eastern arm junction). Please see section 4.8 of this report.

F) Agrees to exercise his discretion not to hold a public inquiry on the consultation process.

7. Reason for decision

Support shown by residents for the introduction of a controlled parking zone in the informal consultation.

The removal of proposed VSN CPZ in Somerset Road between Burghley Road and Newstead Way (its eastern arm junction) which is private road and in line with the views expressed by residents.

The introduction of 'at any time' waiting restrictions will improve road safety in the area.

8. Alternative options considered and why rejected

- 8.1 Do nothing. This would not address the current parking demands of the residents in respect of their views expressed during the informal consultation, as well as the Council's duty to provide a safe environment for all road users.
- 8.2 Not to introduce the proposed double yellow lines. In the event of an incident, however, this would put the Council at risk and the Council could be considered as failing in its duties by not giving safety and access priority

9. Declarations of Interest

Mentir Messa

None

10. Publication of this decision and call in provision

Send this form and the officer report* to democratic.services@merton.gov.uk for publication. Publication will take place within two days. The call-in deadline will be at Noon on the third working day following publication.

Cllr Martin Whelton

Cabinet member for regeneration, environment and housing

8 November, 2017

Committee: Cabinet Member Report

Date: 2nd November 2017

Wards: Village

Subject: Proposed VNS CPZ Newstead Way & Somerset Road – Informal consultation.

Lead officer: Chris Lee, Director of Environment & Regeneration.

Lead member: Councillor Martin Whelton, Cabinet Member for Regeneration, Environment

and Housing.

Contact Officer: Paul Atie, Tel: 020 8545 3337

Email: mailto:paul.atie@merton.gov.uk

Recommendations:

That the Cabinet Member considers the issues detailed in this report and

- A) Notes the results of the informal consultation carried out between 7 and 29 September 2017 on the proposals to introduce a Controlled Parking Zone (CPZ) VNS to include Newstead Way and Somerset Road between Burghley Road and Church Road. Leaflet attached in Appendix 2
- B) Agrees to proceed with a statutory consultation to introduce VNS to include Newstead Way and Somerset Road, between Newstead Way (its eastern arm junction) and Church Road, operational Monday to Friday between 10am and 4pm as shown in Drawing No. Z78-348-01 Rev A and attached in Appendix 1.
- C) Agrees to proceed with the statutory consultation of the relevant Traffic Management Orders (TMOs) and the implementation of the 'At any time' waiting restrictions within the proposed zone as shown in Drawing No. Z78-348-01 and attached in Appendix 1
- D) Agrees to proceed with statutory consultation to introduce electric charging points in Somerset Road close to its junction with Newstead Way (eastern arm) as shown in Drawing No. Z78-348-01 and attached in Appendix 1
- E) Agrees to abandon the proposed VSN CPZ in Somerset Road between Burghley Road and Newstead Way (its eastern arm junction). Please see section 4.8 of this report.
- F) Agrees to exercise his discretion not to hold a public inquiry on the consultation process.

1. PURPOSE OF REPORT AND EXECUTIVE SUMMARY

- 1.1 This report presents the results of the informal consultation carried on the Councils' proposals to introduce 'CPZ' VNS to include Newstead Way and Somerset Road between Burghley Road and Church Road.
- 1.2 Agrees to proceed with a statutory consultation to introduce VNS to include Newstead Way and Somerset Road, between Newstead Way (its eastern arm junction) and Church Road, operational Monday to Friday between 10am and 4pm as shown in Drawing No.

Z78-348-01 Rev A and attached in Appendix 1.

- 1.3 It seeks approval to proceed with the statutory consultation of the relevant Traffic Management Orders (TMOs) and the implementation of the 'At any time' waiting restrictions within the proposed zone as shown in Drawing No. Z78-348-01 and attached in Appendix 1.
- 1.4 Agrees to proceed with statutory consultation to introduce electric charging points in Somerset Road close to its junction with Newstead Way (eastern arm) as shown in Drawing No. Z78-348-01 and attached in Appendix 1

2. DETAILS

- 2.1 The key objectives of parking management include:
 - Tackling of congestion by reducing the level and impact of traffic in town centres and residential areas.
 - Making the borough's streets safer and more secure, particularly for pedestrians and other vulnerable road users through traffic management measures.
 - Managing better use of street spaces for people, goods and services, ensuring that priority is allocated to meet the objectives of the strategy.
 - Improving the attractiveness and amenity of the borough's streets, particularly in town centres and residential areas.
 - Encouraging the use of more sustainable modes of transport.
- 2.2 Controlled parking zones aim to provide safe parking arrangements, whilst giving residents and businesses priority access to available kerbside parking space. It is a way of controlling the parking whilst improving and maintaining access and safety for all road users. A CPZ comprises of yellow line waiting restrictions and various types of parking bays operational during the controlled times. These types of bays include the following:

<u>Permit holder bays</u>: - For use by resident permit holders, business permit holders and those with visitor permits.

<u>Pay and display shared use/permit holder bays</u>: - For use by pay and display customers and permit holders.

- 2.3 A CPZ includes double yellow lines (no waiting 'At Any Time') restrictions at key locations such as at junctions, bends and along certain lengths of roads (passing gaps) where parking impedes the flow of traffic or would create an unacceptable safety risk e.g. obstructive sightlines or unsafe areas where pedestrians cross. These restrictions will improve access for emergency services; refuse vehicles and the overall safety for all road users, especially those pedestrians with disabilities and parents with prams. Any existing double yellow lines at junctions will remain unchanged.
- 2.4 The CPZ design comprises mainly of permit holder bays to be used by residents, their visitors or business permit holders and a limited number of pay and display shared use bays, which are mainly located near businesses. The layout of the parking bays are arranged in a manner that provides the maximum number of suitable parking spaces without jeopardising road safety and the free movement of traffic.

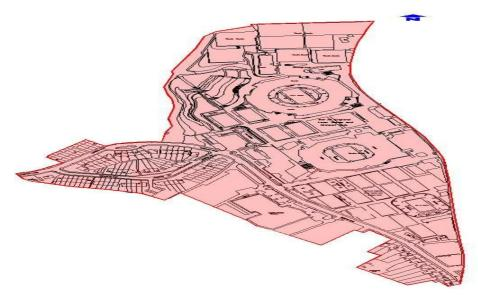
- 2.5 Within any proposed CPZ or review, the Council aims to reach a balance between the needs of the residents, businesses, visitors and all other users of the highway. It is normal practice to introduce appropriate measures if and when there is a sufficient majority of support or there is an overriding need to ensure access and safety. In addition the Council would also take into account the impact of introducing the proposed changes in assessing the extent of those controls and whether or not they should be implemented.
- 2.6 The Council received a petition from Newstead Way and Somerset Road (between Burghley Road and Church Road) requesting the introduction of a Controlled Parking Zone (CPZ) in their roads.
- 2.7 Electric Vehicle Charging points
- 2.7.1 A key objective of the Mayor's Transport Strategy is to facilitate the delivery of a network of Electrical Vehicle Recharging Points (EVRPs) across London. This is reinforced by documents such as the Electric Vehicle Delivery Plan and the Ultra-Low Emissions Vehicles Delivery plan for London.
- 2.7.2 It is anticipated that the numbers of electric and hybrid vehicles is set to rise in Merton and neighbouring boroughs over the next few years and requests for EVRPs is likely to increase, as manufacturers bring more electric vehicles to the market each year.
- 2.7.3 Merton Council is committed to improving air quality and promoting sustainable modes of transport. EV charging bays and associated EV charging points are amongst a number of measures the Council is introducing to encourage motorists to switch to low carbon vehicles (including electric vehicles).

3. ALTERNATIVE OPTIONS

- 3.1 Do nothing. This would not address the current parking demands of the residents in respect of their views expressed during the informal consultation, as well as the Council's duty to provide a safe environment for all road users.
- 3.2 Not to introduce the proposed double yellow lines. In the event of an incident, however, this would put the Council at risk and the Council could be considered as failing in its duties by not giving safety and access priority.

4. INFORMAL CONSULTATION

- 4.1 The Council carried out an informal consultation between 7 and 29 September 2017 on the proposals to introduce a Controlled Parking Zone (CPZ) VNS to include Newstead Way and Somerset Road between Burghley Road and Church Road and associated yellow line restrictions.
- 4.2 The consultation resulted in a total of 36 questionnaires returned (after removing duplicates / multiple returns from some households and Somerset Road between Burghley and No 156 Somerset Road, private section), representing a response rate of 55%. A summary table of the results is attached as *Appendix 3*. See plan below showing the extent of the consultation.



4.3 As shown in table 1 below, of the 36 who responded, 86% support a CPZ in their road, compared to 8% who do not and 6% who are unsure.

Table 1 – summary of results to question: Do you support a CPZ?

			DO YOU	SUPPORT A CI	PZ	
ROAD	YES	NO	UNSURE	% YES	% NO	% UNSURE
Church Road	1	0	0	100%	0%	0%
Newstead Road	19	2	2	83%	9%	9%
Somerset Road	11	1	0	92%	8%	0%
Total	31	3	2	86%	8%	6%

4.4 Of the 36 who responded, 88% support a CPZ in their road if their neighbouring roads were included in a CPZ, compared to 6% who do not, 6% who are unsure or who made no response. As shown in table 2 below.

Table 2 – summary of results to question: Would you want support parking controls if neighbouring roads did?

ROAD		W		support parkin ouring roads di		
	YES	NO	UNSURE	% YES	% NO	% UNSURE
Church Road	1	0	0	100%	0%	0%
Newstead Way	20	1	2	87%	4%	9%
Somerset Road	11	1	0	92%	8%	0%
Total	32	2	2	88%	6%	6%

4.5 Residents were also asked which days of operation they would prefer if a CPZ was introduced in their road. Results show that 83% of respondents prefer Monday – Friday and 17% support Monday - Saturday as shown in table 3.

Table 3 – summary of results to question: Preferred days of operation?

		PREFER	RED HOURS OF OPERA	TION
ROAD	MON - FRI	MON - SAT	% MON - FRI	% MON - SAT
Church Road	1	0	100%	0%
Newstead Road	20	3	87%	13%
Somerset Road	9	3	75%	25%
Total	30	6	83%	17%

4.6 Residents were further asked which hours of operation they would prefer should the CPZ be introduced in their road. Results show that 31% of respondents prefer 8.30am – 6.30pm, while 44% prefer 10am – 4pm and 25% prefer 11am – 3pm. As shown in table 4.

Table 4 – summary of results to question: Preferred hours of operation?

			PREFERRE	D HOURS OF OPER	ATION	
ROAD	8.30am - 6.30pm	10am – 4pm	11am – 3pm	% 8.30am – 6.30pm	% 10am – 4pm	% 11am – 3pm
Church Road	0	1	0	0%	100%	0%
Newstead Road	6	10	7	26%	44%	30%
Somerset Road	5	5	2	42%	42%	16%
Total	11	16	9	31%	44%	25%

Electric Vehicles charging points

4.7 As part of the CPZ proposal, electric charging points are proposed in Somerset Road close to its junction with Copse Hill. The installation, operation, electricity costs and maintenance of any "open" electric vehicle charging point would be the sole responsibility of Bluepoint. The Council is only responsible for progressing the necessary Traffic Management Orders and highway maintenance with recoverable costs. Bluepoint's investment costs would be recovered through fees and charges.

Somerset Road (Private section)

4.8 An informal consultation was carried out to gauge residents' opinions of possible support for the principal of a CPZ in Newstead Way and Somerset Road between Burghley Road and Church Road. The results show that residents who responded from Somerset Road between Burghley Road and the eastern junction of Newstead Way do not support a CPZ in the private section. Residents do not want any elements of the CPZ on the land they are responsible for. It is, therefore, recommended that this section of Somerset Road is removed from the proposed CPZ.

Ward Councillor Comments

4.9 The local Ward Councillors have been fully engaged during the consultation process. Although the Ward Members have been advised of the outcome of the consultation and officer's recommendations, at the time of writing this report, no comments have been received against the proposed measures.

5. PROPOSED MEASURES

- 5.1 Based on the results of the informal consultation, it is recommended that a statutory consultation is carried out to include Newstead Way and Somerset Road, between the eastern junction of Newstead Way and its junction with Church Road into the proposed VNS CPZ, operational Monday to Friday between 10am and 4pm as shown in Drawing No. Z78-349-01 rev A and attached in Appendix 1.
- 5.2 It recommended that the relevant Traffic Management Orders (TMOs) is made and the implementation of the 'At any time' waiting restrictions (as consulted) in the Quadrant as shown in Drawing No. Z78-349-01and attached in Appendix 1.
- 5.3 It is recommended that a statutory consultation is carried out to introduce 2 electric charging points in Somerset Road close to the eastern junction of Newstead Way.
- 5.4 The CPZ design comprises of mainly permit holder bays to be used by residents, businesses and their visitors with some pay and display and shared use facilities made available for pay & display customers. The layout of the parking bays are arranged in a manner that provides the maximum number of suitable parking spaces without jeopardising road safety and the free movement of traffic.

5.5 Permit issue criteria

It is proposed that the residents' permit parking provision should be identical to that offered in other controlled parking zones in Merton at the time of consultation. The cost of the first permit in each household is £65 per annum; the second permit is £110 and the third permit cost is £140. An annual Visitor permit cost is £140.

In November 2016, the Council agreed to introduce a Diesel Levy to all those permit holders with a diesel vehicle. The Levy will be applied incrementally over the next 3 financial years with costs set at 2017/18 = £90, 2018/19 = £115 and 2019/20 = £150. The Diesel Levy will be in addition to the cost of permits. Permit holders will be advised accordingly when making their permit application. Those residents with all-electric vehicles will only have to pay a reduced rate of £25 instead of £65.

5.7 Visitors' permits

All-day Visitor permits are £2.50 and half-day permits at £1.50. Half-day permits can be used between 8.30am & 2pm or 12pm & 6.30pm. The allowance of visitor permits per adult in a household shall be 50 full-day permits, 100 half-day permits or a combination of the two.

5.8 Trades permits

Trade Permits are priced at £900 per annum. Trades permits can also be purchased for 6 months at £600, 3 months at £375, 1 month at £150 and Weekly at £50.

5.9 Pay and display tickets

It is recommended that the charge for parking within the pay and display shared use/permit holder bays reflect the standard charges applied to these types of bays in the borough, at the time of consultation. The cost will be £1.20 per hour.

6. TIMETABLE

6.1 The statutory consultation is planned to be carried out in November/December 2017. The consultation will include the erection of the Notices on lamp columns in the area; the publication of Council's intentions in the Local Guardian and the London Gazette. The documents will also be available at the Link, Civic Centre and on the website. A newsletter will also be distributed to all consultees. It will detail the result of the informal consultation; Council's intention of undertaking of the statutory consultation on the proposed parking controls and a plan.

7 FINANCIAL RESOURCE AND PROPERTY IMPLICATIONS

- 7.1 The cost of implementing the proposed measures is estimated at £25k. This includes the publication of the Made Traffic Management Orders, the road markings and the signs.
- 7.2 The Environment and Regeneration revenue budget for 2016/17 currently contains a provisional budget for Parking Management schemes. The cost of this proposal can be met from this budget.

8. LEGAL AND STATUTORY IMPLICATIONS

- 8.1 The Traffic Management Orders would be made under Section 6 and Section 45 of the Road Traffic Regulation Act 1984 (as amended). The Council is required by the Local Authorities Traffic Order (Procedure) (England and Wales) Regulations 1996 to give notice of its intention to make a Traffic Order (by publishing a draft traffic order). These regulations also require the Council to consider any representations received as a result of publishing the draft order.
- 8.2 The Council has discretion as to whether or not to hold a public inquiry before deciding whether or not to make a traffic management order or to modify the published draft order. A public inquiry should be held where it would provide further information, which would assist the Council in reaching a decision.
- 8.3 The Council's powers to make Traffic Management Orders arise mainly under sections 6, 45, 46, 122 and 124 and schedules 1 and 9 of the RTRA 1984.

9. HUMAN RIGHTS & EQUALITIES AND COMMUNITY COHENSION IMPLICATIONS

- 9.1 The implementation of new CPZs and the subsequent changes to the original design affects all sections of the community especially the young and the elderly and assists in improving safety for all road users and achieves the transport planning policies of the government, the Mayor for London and the Borough.
- 9.2 By maintaining clear junctions, access and sightlines will improve, thereby improving the safety at junctions by reducing potential accidents.

- 9.3 The Council carries out careful consultation to ensure that all road users are given a fair opportunity to air their views and express their needs. The design of the scheme includes special consideration for the needs of people with blue badges, local residents, businesses without prejudice toward charitable and religious facilities. The needs of commuters are also given consideration but generally carry less weight than those of residents and local businesses.
- 9.4 Bodies representing motorists, including commuters are included in the statutory consultation required for draft traffic management and similar orders published in the local paper and London Gazette.

10. CRIME AND DISORDER IMPLICATIONS

10.1 N/A

11. RISK MANAGEMENT IMPLICATIONS

- 11.1 The risk of not progressing to the statutory consultation on the proposed parking arrangements is that the consultees will not have a further opportunity to air their views and the Council would not be able to progress toward implementation which is supported by majority as demonstrated via the informal consultation. Not to progress the proposed measures will do nothing to address existing parking difficulties and will not assist the residents and the local business community. It will also do nothing to address the obstructive parking that has been identified.
- 11.2 The proposed measures may cause some dissatisfaction from those who have requested status quo or other changes that cannot be implemented but it is considered that the benefits of introducing the measures outweigh the risk of doing nothing.

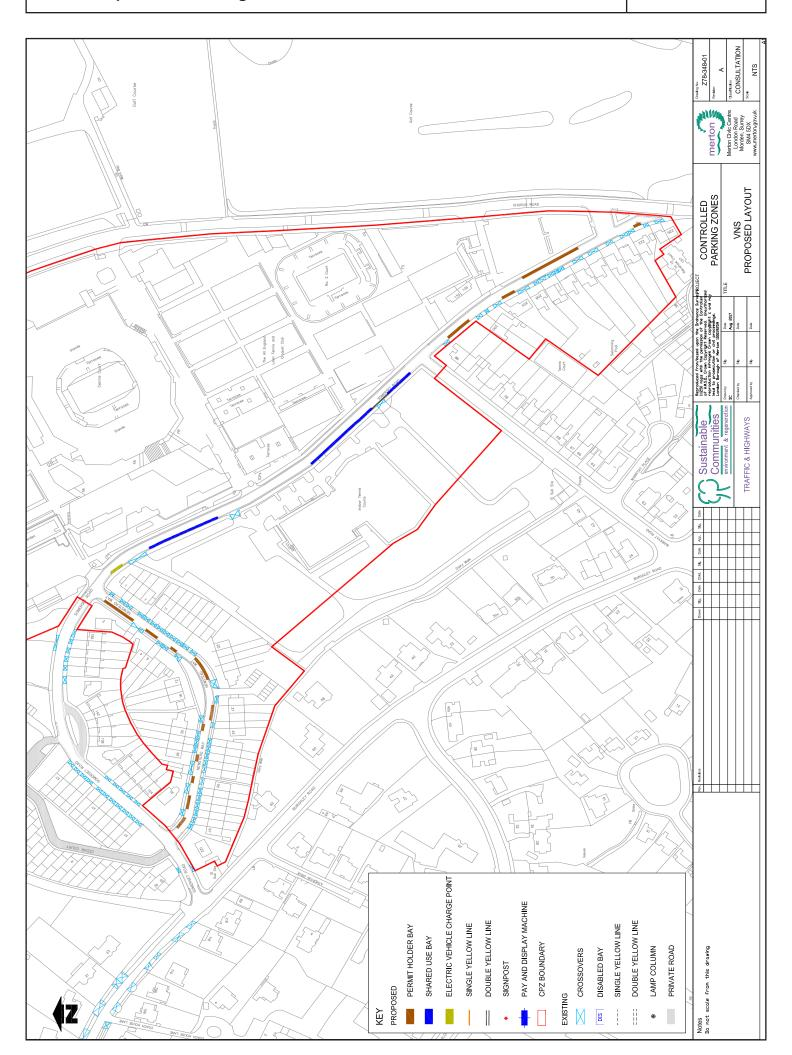
12. ENVIRONMENTAL IMPICATIONS

- 12.1 When determining the type of parking places are to be designated on the highway, section 45(3) requires the Council to consider both the interests of traffic and those of the owners and occupiers of adjoining properties. In particular, the Council must have regard to: (a) the need for maintaining the free movement of traffic, (b) the need for maintaining reasonable access to premises, and (c) the extent to which off-street parking is available in the neighbourhood or if the provision of such parking is likely to be encouraged by designating paying parking places on the highway.
- 12.2 By virtue of section 122, the Council must exercise its powers under the RTRA 1984 so as to secure the expeditious, convenient and safe movement of vehicular and other traffic including pedestrians, and the provision of suitable and adequate parking facilities on and off the highway. These powers must be exercised so far as practicable having regard to the following matters:-
 - (a) the desirability of securing and maintaining reasonable access to premises.
 - (b) the effect on the amenities of any locality affected including the regulation and restriction of heavy commercial traffic so as to preserve or improve amenity.
 - (c) the national air quality strategy.
 - (d) facilitating the passage of public service vehicles and securing the safety and convenience of their passengers.
 - (e) any other matters appearing to the Council to be relevant.

13. APPENDICES

13.1 The following documents are to be published with this report and form part of the report.

Appendix 1 – Drawing No. Z78-348-01 rev A Appendix 2 – Informal consultation document.



Controlled Parking Zone (CPZ)

Proposed Zone VNS - Newstead Way and Somerset Road.



ISSUE DATE: 31 AUGUST 2017

Dear Resident / Business

The purpose of this leaflet is to seek your views on proposals to introduce a Controlled Parking Zone (CPZ) in Newstead Way and Somerset Road (Between Burghley Road and Church Road. This proposal is in response to petitions received from local residents of the above roads who are experiencing parking difficulties in their road(s).

To address residents' parking and access concerns the Council is undertaking an informal consultation to seek your views on proposals to control parking in your road (see enclosed plans for the proposals).

It is important to note that the proposed double yellow lines in the area are paramount to ensure safety and access for all road users. Regardless of the outcome of the proposed CPZ consultation officers will strongly recommend to the Cabinet Member that the proposed double yellow lines are introduced. This will ensure clear access for all road users including pedestrians.

This area is currently being proposed as a new zone thereby allowing residents to choose the hours of operation. Due to the scale of the attached plan it may be difficult for some to view the proposed restrictions. It is, therefore, recommended that residents view the plans on the website www.merton.gov.uk/cpzvns or inspect larger scale plan deposited at the Civic Centre reception and Wimbledon Library.

HOW WILL IT WORK?

All road space in a CPZ is managed by some form of restrictions. Parking is only permitted where safety, access and sight lines are not compromised. It is, therefore, normal practice to introduce double yellow lines at key locations such as at junctions, bends, turning heads and at specific locations along lengths of roads where parking would impede the passing of

vehicles. It is also necessary to provide yellow lines (effective during the CPZ hours of operation or "At Any time" where the kerb is lowered, i.e. at crossovers for driveways.

The Council aims to reach a balance between the needs of the residents, businesses and the safety of all road users. In the event that the majority of those consulted do not support a CPZ in their road or area, and if the Cabinet Member agrees, officers will recommend that only the proposed double yellow lines identified at key locations are introduced to improve safety and nd maintain access for all road users including pedestrians.

PROPOSAL

The proposals include a number of provisions which are detailed below

Operational Hours - The choice of operational hours are explained below:

All Day Controls (8.30am - 6.30pm) - This will provide maximum protection to the residents by removing short and long-term parking. It will, however, be less flexible for residents and their visitors who will need to obtain a visitor's permit from the resident they are visiting in order to park in the permit holder bays.

Part Time Controls (10am - 4pm) - These operating times offer less restrictions on residents and their visitors than 'all day' controls. It is still effective in preventing long-term parking. However, it may encourage other short term parking outside the restricted time, by non-residents such as shift workers and non-residents who may also work their way around the 6 hours by moving their vehicles and then returning to park for the rest of the day. Residents returning from work later in the afternoon may find less available parking in their street due to this.

www.merton.gov.uk

4 hours controls (11am - 3pm) - These operating times offer fewer restrictions for residents and their visitors than the "all day" or 6 hours control. It is still effective in preventing commuters and other long stay parking. However, it may encourage short-term parking outside the operating times by non-residents or businesses. Residents returning from work later in the afternoon may find less available parking in their road due to this. Motorists unable to park in nearby roads without controls may also take advantage of the available parking outside the controlled times.

The operational include: proposed days Monday to Friday - This will offer more flexibility to residents and visitors at weekends. However it allows non-residents, to park on Saturdays, therefore reducing available parking for your visitors.

Monday to Saturday - Provides maximum protection to the residents. However, it will be more restrictive on visitors who would require a visitor's permit to park during the controlled times.

The standard annual parking permit charges apply regardless of the days or hours the zone operates.

LET US KNOW YOUR VIEWS

The decision on whether or not to proceed with the next step, which would involve a statutory consultation on the proposals, will be subject to the responses received during this consultation. We would ask that you submit your questionnaire online using this link (one vote per household or business) www.merton.gov.uk/cpzvns. The online system has been created to keep costs down and allow the Council to process your views more efficiently. However, if you require a hard copy, please contact Paul Atie, paul. atie@merton.gov.uk and one will be posted to you. Please let us have any comments or suggestions you may have by 29 September 2017 and it is only one vote per household or business.

We regret that due to the number of responses

possible to individually reply to each respondent. W welcome your comments on this proposal, which w be noted and included within the proposed measure where appropriate. It should be noted that subject to th responses received, a recommendation may be mad to only include those roads where there is a majority support of the proposals.

WHAT HAPPENS NEXT

The results of the consultation along with officers' recommendations will be presented in a report to the Cabinet Member for Regeneration, Environment an Housing. Once a decision is made you will be informed accordingly.

Further information on how CPZs work, details of perm costs can be found in our Frequently Asked Question (FAQ's) at www.merton.gov.uk/cpzvns

VILLAGE WARD COUNCILLORS

CIIr Hamish Badenoch

Phone - 020 8545 3396

Email: hamish.badenoch@merton.gov.uk

CIIr John Bowcott

Phone - 020 8946 1011 Email: John.bowcott@merton.gov.uk

Cllr Najeeb Latif

Phone - 020 8545 3396

Email: najeeb.latif@merton.gov.uk

CIIr Martin Whelton

Tel: 020 8545 3425

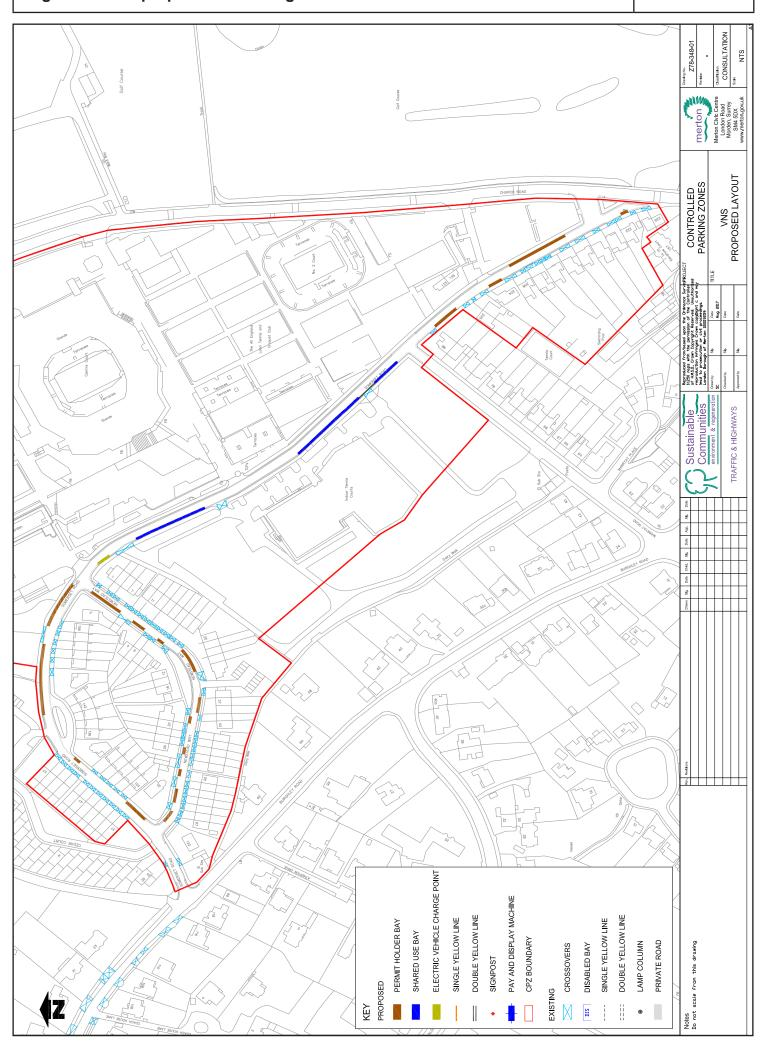
Cabinet Member for Environment,

Regeneration and Housing.

Email: martin.whelton@merton.gov.uk

(The contact details of Ward Councillors are provid-

ed for information purposes only)



Merton Council - call-in request form

2. Which of the principles of decision making in Article 13 or has not been applied? (required)	f the cons
Required by part 4E Section 16(c)(a)(ii)of the constitution - tick all t	hat apply:
(a) proportionality (i.e. the action must be proportionate to the desired outcome);	
(b) due consultation and the taking of professional advice from officers;	
(c) respect for human rights and equalities;	
(d) a presumption in favour of openness;	
(e) clarity of aims and desired outcomes;	
(f) consideration and evaluation of alternatives;	
(g) irrelevant matters must be ignored.	
3. Desired outcome Part 4E Section 16(f) of the constitution- select one:	
(a) The Panel/Commission to refer the decision back to the decision making person or body for reconsideration, setting out in writing the nature of its concerns.	n
(b) To refer the matter to full Council where the Commission/Panel determines that the decision is contrary to the Policy and/or Budget Framework	9
(c) The Panel/Commission to decide not to refer the matter back	k
to the decision making person or body *	

	Evidence which demonstrates the alleged breach(es) indicated in 2 above (re
e	quired by part 4E Section 16(c)(a)(ii) of the constitution:
j.	Documents requested
•	bocuments requested
.	Witnesses requested
	Williasso Toquestou

The call in form and supporting requests must be received by 12 Noon on the third working day following the publication of the decision.

The form and/or supporting requests must be sent:

- EITHER by email from a Councillor's email account (no signature required) to democratic.services@merton.gov.uk
- OR as a signed paper copy to the Head of Democracy Services, 7th floor, Civic Centre, London Road, Morden SM4 5DX.

For further information or advice contact the Head of Democracy Services on 020 8545 3864